



Mapping the World from the air new technologies and products

Jan Sirotek, 28.10.2010







Content





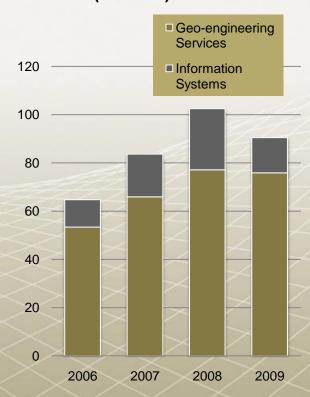
- Who is Blom?
- Products and services
- Technologies
- Special applications
- BLOM Urbex

Who is BLOM?



- The largest company in Europe
- Headquarters in Oslo, Norway
- Company listed at stock exchange Oslo (BLO)
- 32 companies in 24 countries
- Over 1.200 employees
- Two main areas
 - BLOM Geo-engineering services
 - BLOM Information services
- In 2009 turnover 90,5 M EUR, EBITDA 11,3 M EUR

Turnover 2006 - 2009 (mil. EUR)



Data capturing: Extensive human and technical resources





Technical equipment











- 18 own aircrafts equipped for aerial photography
- 14 leased aircrafts, 4 leased helicopters
- 10 most modern large format VEXCEL Ultracam digital cameras
- Leica ADSL40 sensors
- 5 LIDAR systems
- 5 special TopEye LIDAR systems
- Bathymetrical scanner HAWKEYE
- Multispectral scanner MIVIS
- Thermal camera
- GPS, total stations, terrestrial scanners

Products and services



Information systems



Geo-engineering services





Products and services



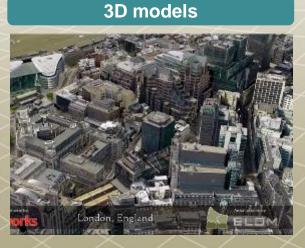












BLOM's philosophy





- Strong technical, human and financial resources for realization of large international projects
- Wide spectrum of mapping and geographical services fulfilling both local and international standards
- Taylor made solutions
- Willingness to provide top quality, well structured geo-data suitable for GIS analysis and support of decisions
- We focus on customer needs and we adopt our solutions and services to them. We use for that all our resources including many experienced engineers, aircrafts, helicopters, cameras, laser scanners and computer and surveying equipment
- Our approach allows us to offer full range of data and services for GIS projects of both local and international scale

References



- Thousands of realized projects worldwide during more than 50 years
- Experience with different CAD/GIS/IT platforms
- Largest geo-database in Europe (BlomURBEX)
- Since 2009 in CEE



































Aircrafts and Technology



























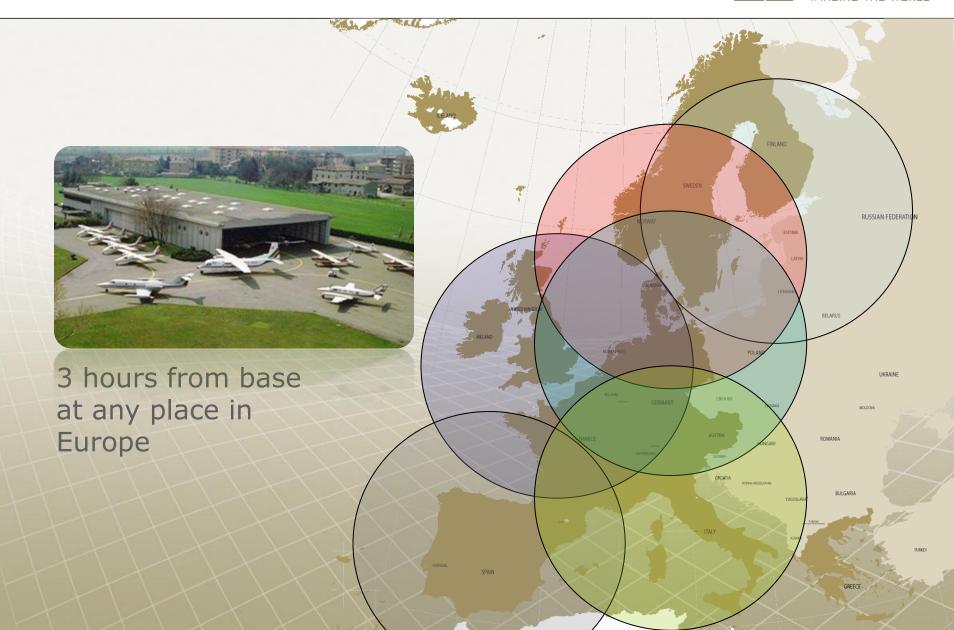
Different sensors





European coverage





Aerial photography






- Aerial images with high resolution up to 3 cm/pixel
- Largest capacity in Europe
 - 10 large format digital cameras
 - Over 2.000 flight hours per year
- Usage
 - RGB/CIR orthophoto processing
 - Digital models (DTM, 3D City)
 - Update of map data
 - Mapping accuracy up to 14 cm in position



Aerial images RGB/CIR






Trueorthophoto





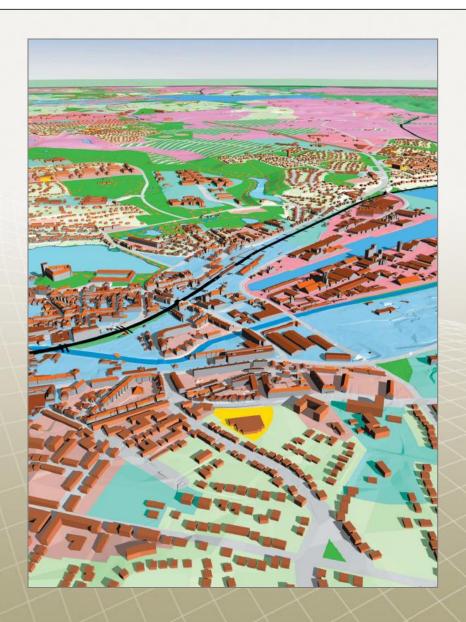
Photogrammetric mapping






3D city models and visualisation







LIDAR







- Laser scanning
- Both fixed and rotor wing
 - 6 aircraft based sensors
 - 5 helicopter based sensors
- Digital terrain and surface models
- High resolution up to 30 points per sq.m
- High accuracy up to 20 mm in height

LIDAR








3 Pilot Display

(5) Sensor





ALTM GEMINI

TOPEYE

Aircraft or helicopter



Helicopter:

- Low altitude < 1'000 m
- High accuracy in height 2-10 cm
- Corridors (roads, powerlines)
- Small or mid sized areas, flight line FL < 10-20 km

Aircraft:

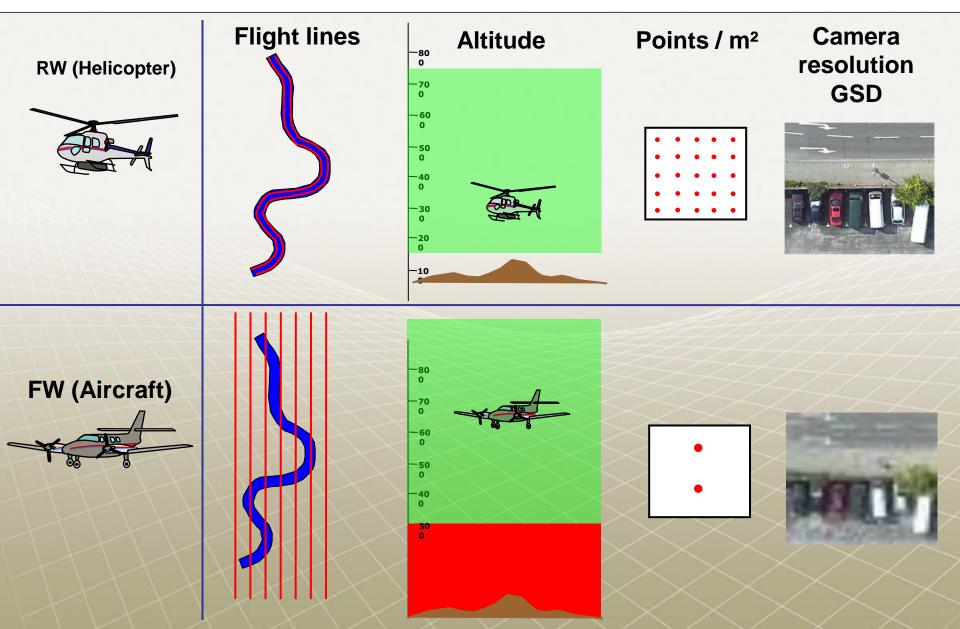
- High altitude 750-3000 m
- Accuracy 5-50 cm
- Large areas
- Remote localities, ferry flights






Aircraft x Helicopter






LIDAR - aircraft applications





LIDAR - helicopter applications





Oblique images







- Exclusive contract with Pictometry[®] for Europe until 2015
- 15 Pictometry® systems based on 5 cameras
- Angle ca 40°
- Each object visible from 12-20 views
- Flexible fleet only for oblique images purposes
- Year capacity 50,000km² p.a. (resolution 10cm)

Camera system







Oblique images






- Images normally captured with 10 cm resolution (3 000 feet flying height)
- Overlap between vertical images normally 60%
- Corner coordinates, exterior and interior orientation parameters available for all images
- DTM included in images
 - DTM from external sources
 - Accuracy of measurements in obliques will vary with quality of DTM
- Orthophoto in library rectified using existing DTM

Oblique images








Measurements







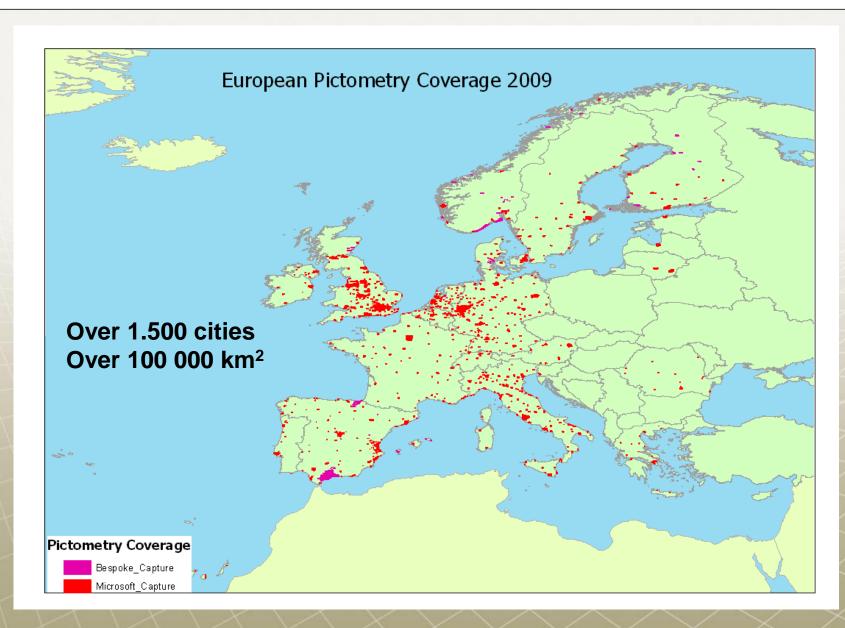




- Coordinates
- Distances
- Areas
- Bearings

European coverage





Thermography




- Most modern thermal camera DigiTHERM developped specially for aerial photography purposes
- Thermal resolution 0.05K and standard range of temperatures is -40°C to 120°C.
- Uncooled microbolometer FPA-detector with resolution of 640x480 pixels
- Direct connection to GPS/IMU enables direct georeferencing of thermal images without necessity of GCPs measurement



Thermography - parameters



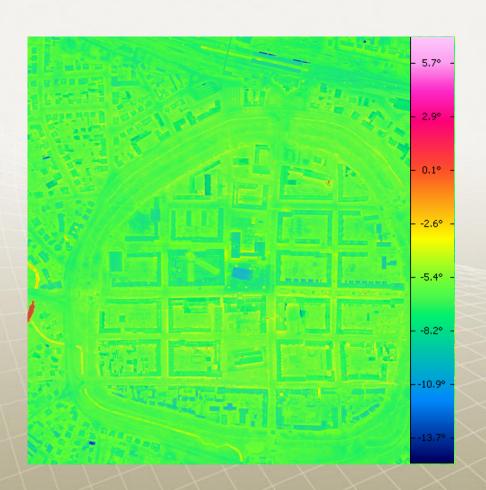


- Spectral resolution 7.5 ... 14 μm
- Pixel size 25 µm
- Sensor head size 16 x 12 mm
- Thermal range -40°C to 120°C
- Thermal resolution NETD < 50 mK
- Accuracy: +/- 1.5 K (0°C ... 100°C) else +/- 2 K
- 16 bit dynamic color scale
- Frequence 60 Hz / frequence of data storage 6
 Hz
- Horizontal accuracy up to 30 cm



Thermography - applications



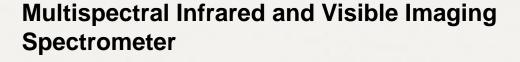


- Thermal orthophoto
- Thermal mapping of municipalities
- Detection of isolation damages
- Detection of danger reactions or fires on waste dumps
- Detection of pipes and leaks
- Animals monitoring

Multispectral scanner







Airborne hyperspectral scanner composed of 4 spectrometers recording 102 spectral bands:

Spectrometer Number	Spectral Region (µm)	Bandwidth (µm)	Band
Visible -NIR	0,433 - 0,833	0,02	20
Middle IR	1,150 - 1,550	0,05	8
Middle IR	2,000 - 2,500	0,008	64
Thermal IR	8,200 - 12,70	0,4	10

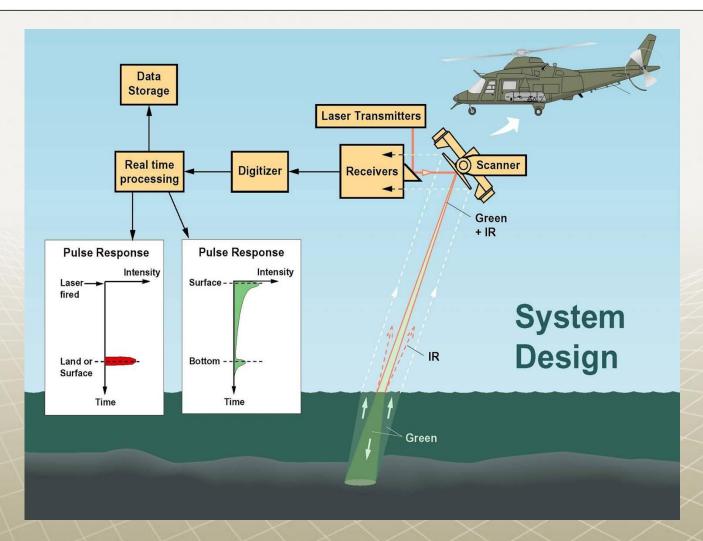
Ground pixel resolution 0.20 x Altitude (in metres)



The instrument is an imaging spectrometer, whose bands have been chosen to meet research needs enabling advanced applications in scientific fields involved in environmental **remote sensing**, like Botanic, Agronomy, Geology, Geomorphology, Pedology, Hydrology, Oceanography, Atmospheric Sciences.

HawkEye II - Bathymetry





Specialized company: Blom Environmental Coastal Surveys (BECS)

HawkEye II - Bathymetry





Surveying works

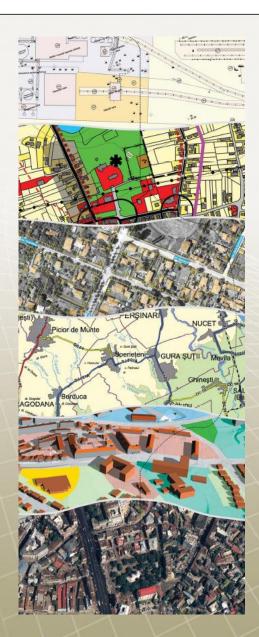




- Entire area of geodesy
 - GPS
 - Mapping
 - Engineering survey
 - Setting out
 - Cadastre services
 - Terrestrial laserscanning
 - Volume calculations

Data processing





- Complex spectre pf services
 - Scanning
 - Vectorising
 - Digitizing
 - Data migration
- Large capacity
- Experience in cadastre and with standards for technical maps
- Experience with all CAD/GIS platforms





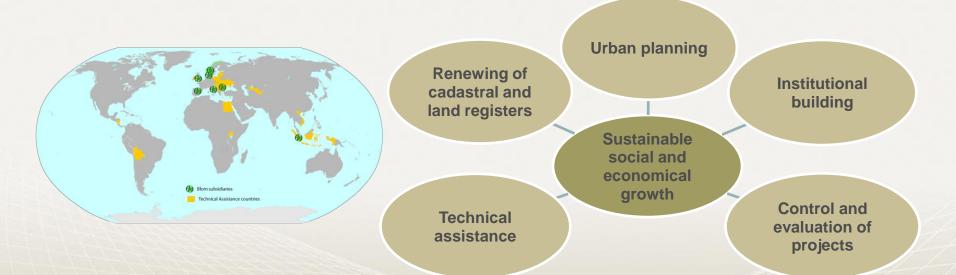






International consultancy







Different fundings

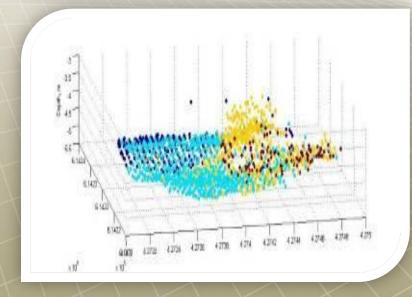
- EU PHARE a TACIS
- World Bank
- EBRD
- American Development Bank
- SIDA, NORAD, NDF
- EU structural funds

Special applications












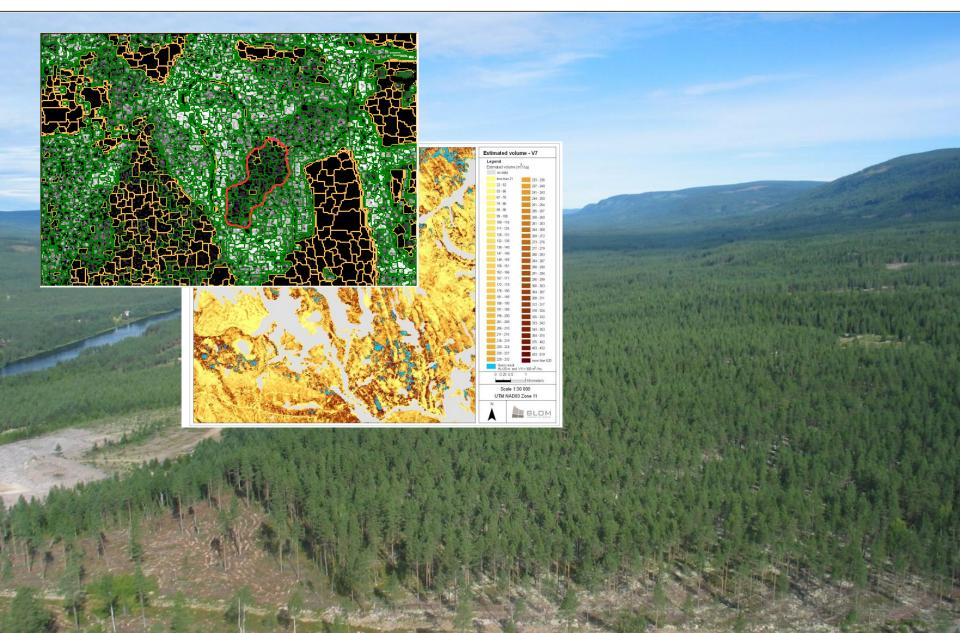
Flood modelling





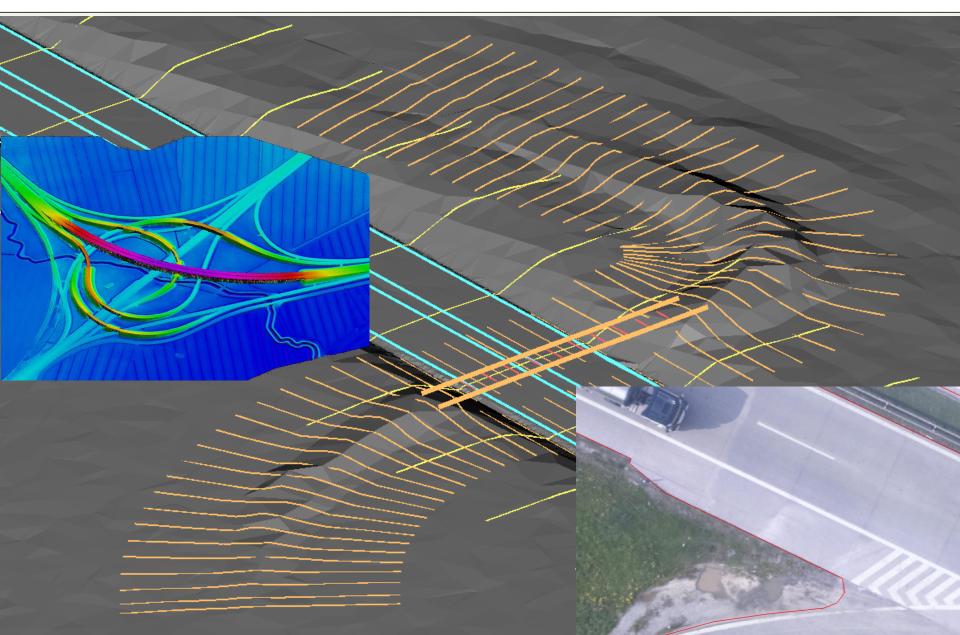
Forrestry mapping






Roads and Highways





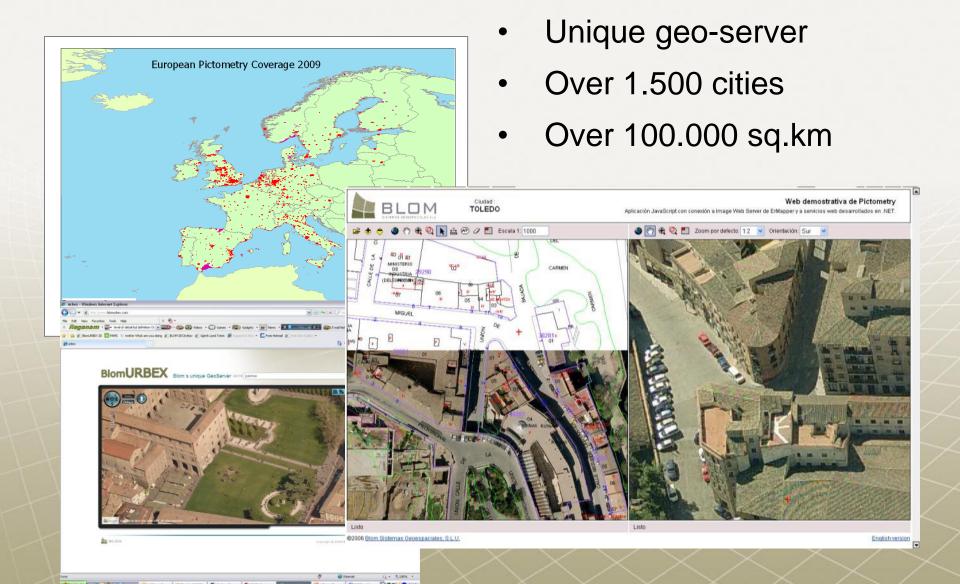
Transmission Lines





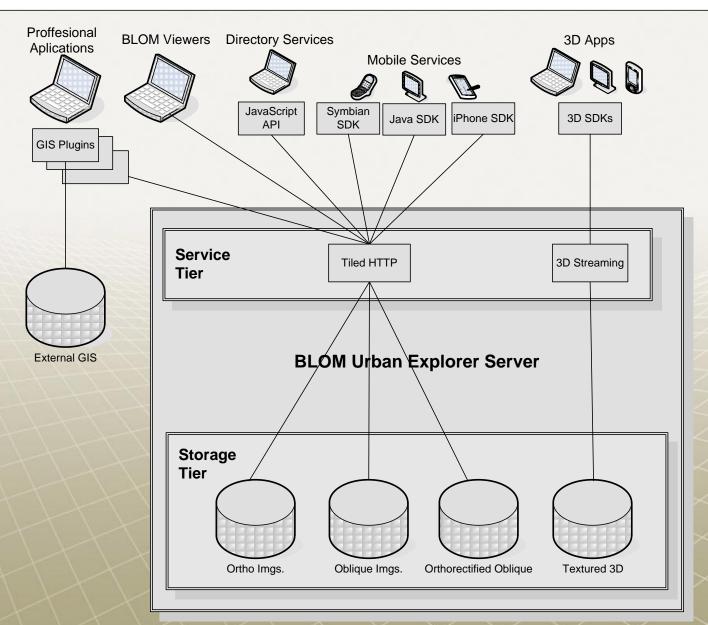












Supported platforms



PC: Local / Internet





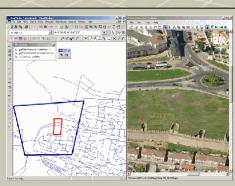
Mobile phones: Local / Internet





G.I.S.: Local / Internet







Plug-ins

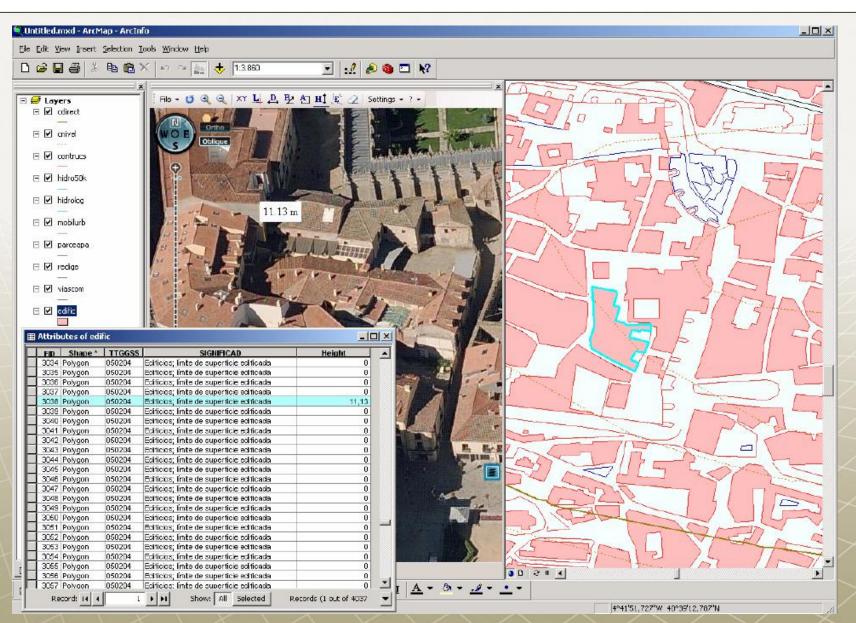






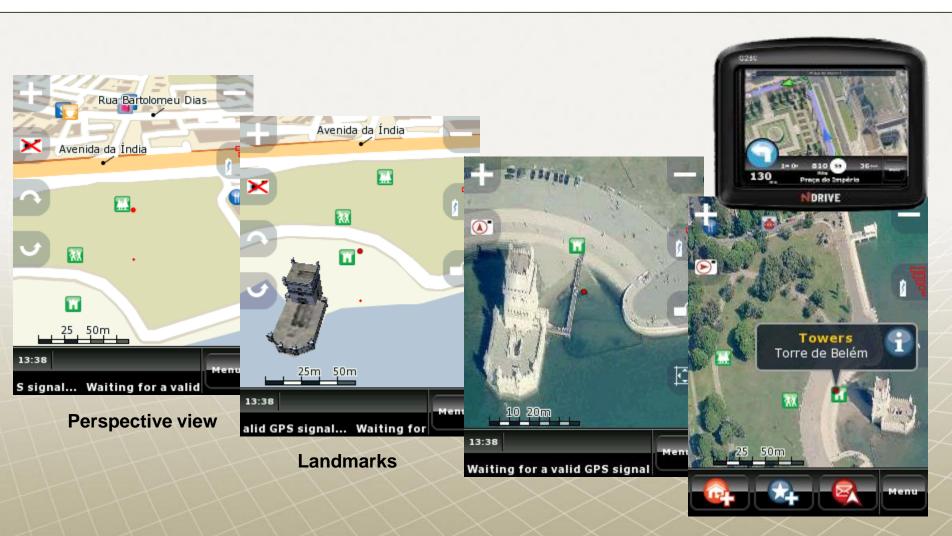
Plug-ins





PhotoNav






Reality view

BlomURBEX 3D



- Agreement with Tele Atlas to create the largest high-quality 3D collection in the world (?)
- Online access on BlomUrbex
- 200 cities worldwide in 2009
- Complete set of 3D map components (BLOD1, BLOD2, BLOD3, BLOD4)







- Extensive capacity
- Most modern technology
- Technical experience
- High quality
- Local understanding
- Competitive pricing









Represented in Slovakia through G-BASE

Data

GIS

Solution









Jan Sirotek +420 602 737 763 jan.sirotek@blomasa.com





